


#### LAKE EUREKA PERMANENT COURSE



#### Players will park near hole 8 and start on hole 8

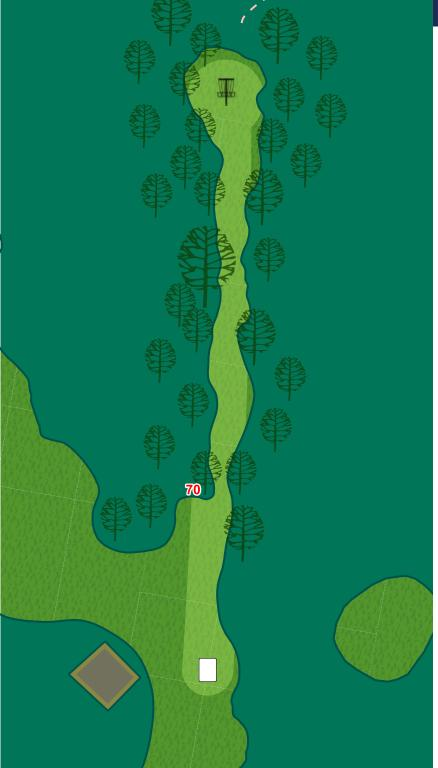
Eureka Perm																			
Hole	1	2	3	4	5	6	7	8	9	10	11	12	13	14	15	16	17	18	Total
Par	3	3	3	3	3	3	4	3	4	3	4	3	3	3	5	4	3	3	60
Distance(FT)	258	234	192	240	294	318	645	444	522	320	542	234	237	303	761	504	264	195	6507
Distance(M)	79	71	59	73	90	97	197	135	159	98	165	71	72	92	232	154	80	59	1983





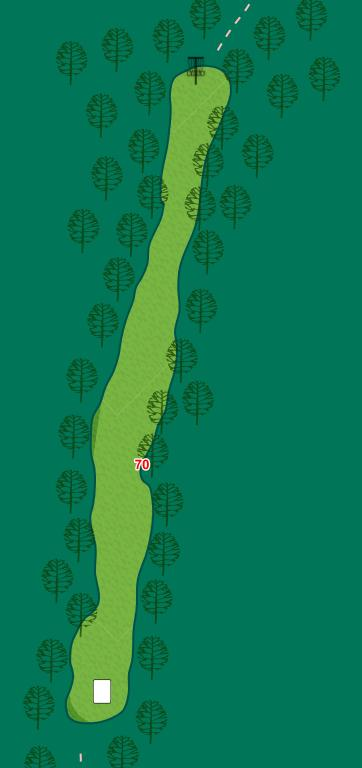
**Par 3** 258 ft

Playground area is out of bounds



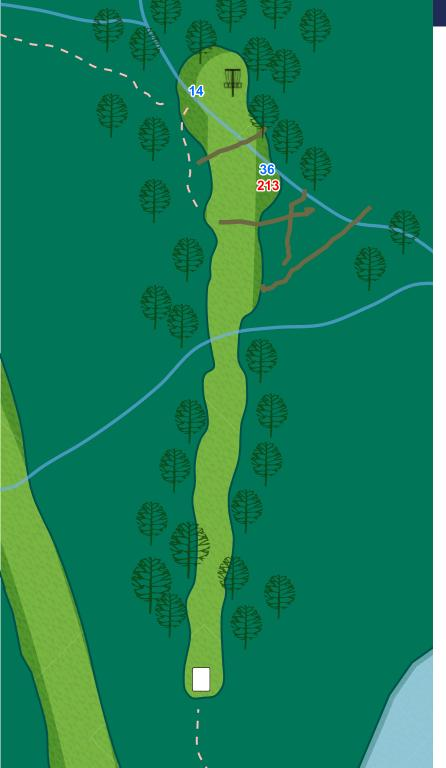


**2** Par 3 234 ft





**3** Par 3 192 ft





#### **4** Par 3 240 ft

Water is played as casual.





**5** Par 3 294 ft

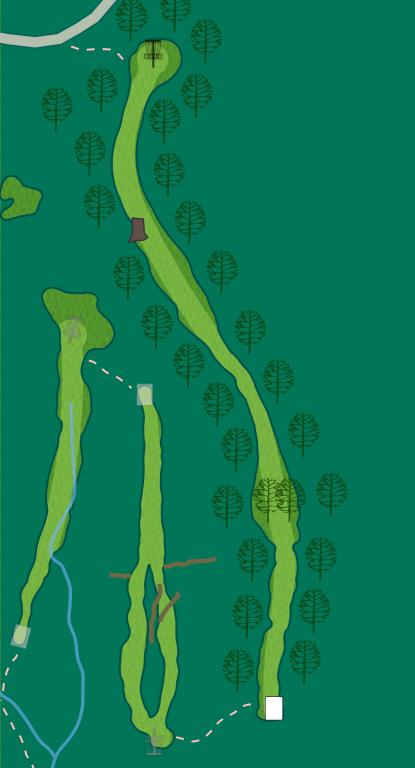
Water is played as casual.





6 Par 3 318 ft

Water is played as casual.





**7** Par 4 645 ft





8 Par 3 444 ft

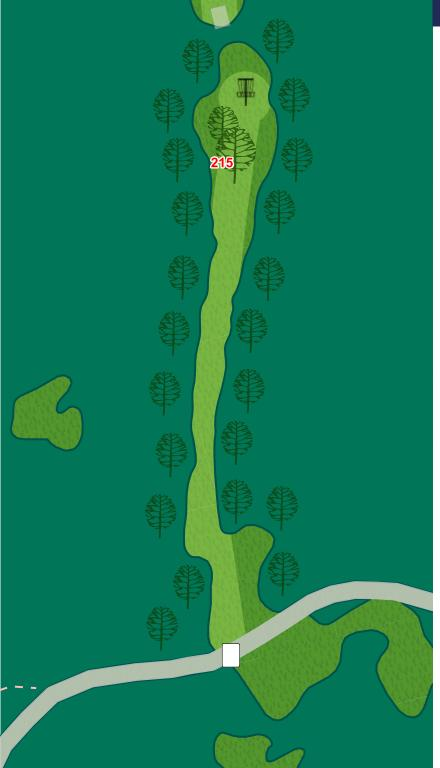
OB in the cornfield long of basket. Gravel road is not OB.





**9** Par 4 522 ft


OB to the right in the residential yard. Gravel road is not OB.





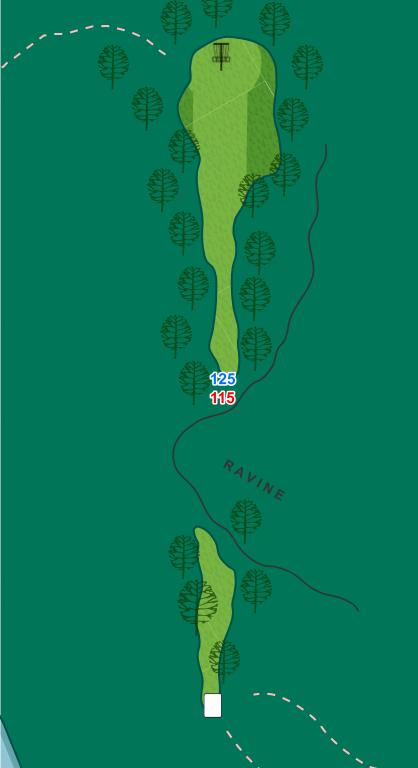
# **10** Par 3 320 ft

Play the long pad



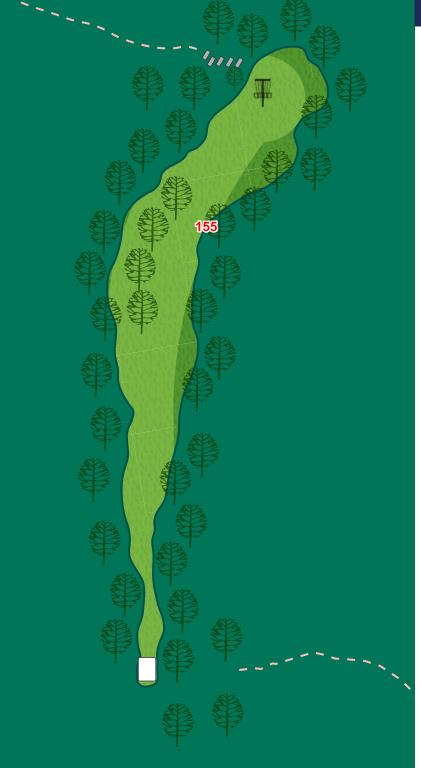


**11** Par 4 542 ft



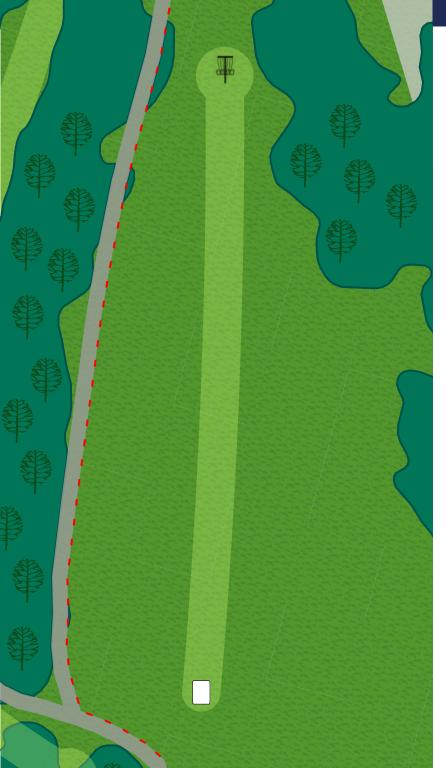


**12** Par 3 234 ft





# **13** Par 3 237 ft





# **14** Par 3 303 ft

OB on or over the walking path to the left. OB in the residential areas to the right.



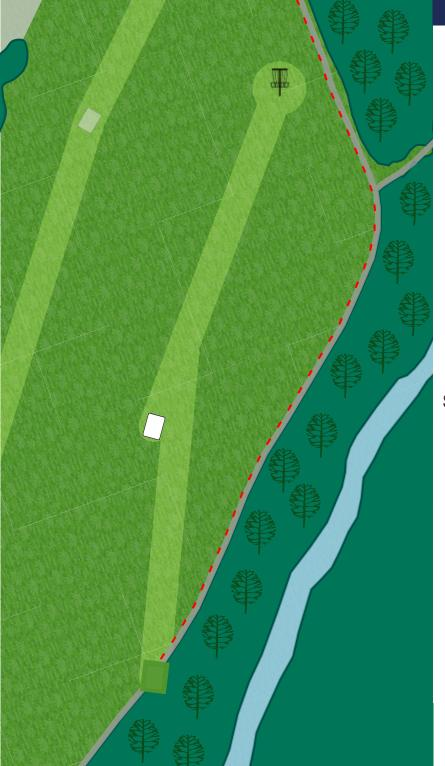


#### **15** Par 5 Short 761 ft

OB in the residential areas to the right.



Elevated Green





#### **16** Par 4 Short 504 ft

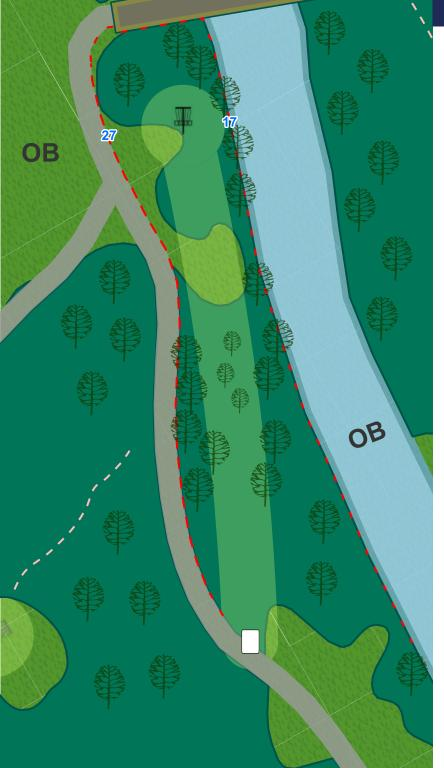
OB on or over the concrete path.





# **17** Par 3 264 ft

OB on or over the walking path to the left.



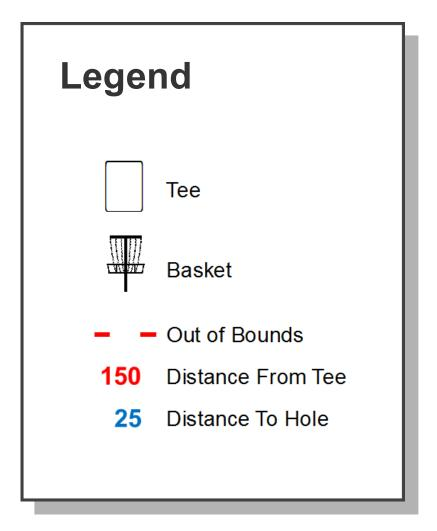


## **18** Par 3 195 ft

OB on or over the walking path to the left. OB to the right beyond painted line. OB on the bridge.







Disclaimer: Map locations and distances are approximate and subject to change or removal. No warranties will be made, stated or implied concerning the accuracy or completeness of data presented in the mapping.